

Major Road:	QUADRA ST
Minor Road:	HOLMES ST
Municipality:	District of Saanich
File Name:	Quadra St and Holmes St - October 2023.xlsx
Location #:	TIN000693
Count ID:	2023074
Date:	October 12, 2023
Day-of-week:	Thursday

Intersection Type:	3-leg
Signalized:	No
Weather:	Sunny, 16°

Vehicle Classification: Car, Trucks, Pedestrian, Bikes

Time of Day	Start	End	Duration
AM	07:30	09:30	02:00
MD	-	-	-
PM	14:00	18:00	04:00
Total	07:30	18:00	06:00

Notes

Comments

Thu Oct 12, 2023 Full Length (7:30 AM-9:30 AM, 2 PM-6 PM) All Classes (Motorcycles, Lights, Single-Unit Trucks, Articulated Trucks, Buses, Pedestrians, Bicycles on Road, Bicycles on Crosswalk) All Movements ID: 1123807, Location: 48.452592, -123.360596, Site Code: TIN000693



McElhanney

Provided by: McElhanney Kamloops 710 Laval Crescent, Kamloops, BC, V2C5P3, CA

Leg	No Access, Side	walk Only	Holmes	St				Quadra S	St				Quadra	St				
Direction	Eastbound	-	Westbo	und				Northbo	und				Southb	ound				
Time	Арр	Ped*	L	R	U	Арр	Ped*	Т	R	U	Арр	Ped*	L	Т	U	Арр	Ped*	Int
2023-10-12 7:30AM	0	3	2	1	0	3	3	40	2	0	42	0	1	64	0	65	0	110
7:45AM	0	2	0	3	0	3	7	74	2	0	76	0	0	88	0	88	0	167
Hourly Total	0	5	2	4	0	6	10	114	4	0	118	0	1	152	0	153	0	277
8:00AM	0	2	2	6	0	8	5	58	1	0	59	0	0	70	0	70	0	137
8:15AM	0	2	2	4	0	6	5	77	1	0	78	0	0	73	0	73	0	157
8:30AM	0	10	1	5	0	6	15	88	4	0	92	0	1	99	0	100	0	198
8:45AM	0	6	4	3	0	7	10	65	1	0	66	0	2	95	0	97	0	170
Hourly Total	0	20	9	18	0	27	35	288	7	0	295	0	3	337	0	340	0	662
9:00AM	0	2	0	2	0	2	4	72	1	0	73	0	0	71	0	71	1	146
9:15AM	0	4	0	2	0	2	0	57	2	0	59	0	0	77	0	77	0	138
Hourly Total	0	6	0	4	0	4	4	129	3	0	132	0	0	148	0	148	1	284
2:00PM	0	5	0	2	0	2	2	88	1	0	89	0	0	84	0	84	0	175
2:15PM	0	7	2	2	0	4	12	116	7	0	123	0	0	77	0	77	0	204
2:30PM	0	9	2	5	0	7	15	122	4	0	126	0	2	95	0	97	0	230
2:45PM	0	5	4	2	0	6	8	93	1	0	94	0	1	88	0	89	0	189
Hourly Total	0	26	8	11	0	19	37	419	13	0	432	0	3	344	0	347	0	798
3:00PM	0	7	2	2	0	4	8	112	1	0	113	1	2	90	0	92	0	209
3:15PM	0	2	0	1	0	1	7	86	1	0	87	1	1	98	0	99	0	187
3:30PM	0	3	0	4	0	4	19	129	0	0	129	0	1	104	0	105	0	238
3:45PM	0	3	2	2	0	4	3	111	3	0	114	0	1	86	0	87	0	205
Hourly Total	0	15	4	9	0	13	37	438	5	0	443	2	5	378	0	383	0	839
4:00PM	0	4	1	3	0	4	4	139	0	0	139	1	1	99	0	100	0	243
4:15PM	0	1	0	3	0	3	4	141	2	0	143	0	2	101	0	103	0	249
4:30PM	0	3	1	0	0	1	5	136	3	0	139	0	1	108	0	109	1	249
4:45PM	0	2	3	3	0	6	7	114	3	0	117	0	6	82	0	88	0	211
Hourly Total	0	10	5	9	0	14	20	530	8	0	538	1	10	390	0	400	1	952
5:00PM	0	3	4	3	0	7	9	140	0	0	140	0	1	102	0	103	0	250
5:15PM	0	9	1	3	0	4	6	103	4	0	107	0	2	107	0	109	0	220
5:30PM	0	6	0	1	0	1	4	96	1	0	97	0	1	102	0	103	0	201
5:45PM	0	2	2	1	0	3	3	91	0	0	91	0	1	101	0	102	0	196
Hourly Total	0	20	7	8	0	15	22	430	5	0	435	0	5	412	0	417	0	867
Total	0	102	35	63	0	98	165	2348	45	0	2393	3	27	2161	0	2188	2	4679
% Approach	-	-	35.7%	64.3%	0%	-	-	98.1%	1.9%	0%	-	-	1.2%	98.8%	0%	-	-	-
% Total	0%	-	0.7%	1.3%	0%	2.1%	-	50.2%	1.0%	0%	51.1%	-	0.6%	46.2%	0%	46.8%	-	-
Motorcycles	0	-	0	0	0	0	-	14	0	0	14	-	0	10	0	10	-	24
% Motorcycles	-	-	0%	0%	0%	0%	-	0.6%	0%	0%	0.6%	-	0%	0.5%	0%	0.5%	-	0.5%
Lights	0	-	33	63	0	96	-	2243	43	0	2286	-	27	2055	0	2082	-	4464
% Lights	-	-	94.3%	100%	0%	98.0%	-	95.5%	95.6%	0%	95.5%	-	100%	95.1%	0%	95.2%	-	95.4%
Single-Unit Trucks	0	-	1	0	0	1	-	25	2	0	27	-	0	24	0	24	-	52
% Single-Unit Trucks	-	-	2.9%	0%	0%	1.0%	-	1.1%	4.4%	0%	1.1%	-	0%	1.1%	0%	1.1%	-	1.1%
Articulated Trucks	0	-	0	0	0	0	-	0	0	0	0	-	0	3	0	3	-	3
% Articulated Trucks	-	-	0%	0%	0%	0%	-	0%	0%	0%	0%	-	0%	0.1%	0%	0.1%	-	0.1%
Buses	0	-	0	0	0	0	-	53	0	0	53	-	0	53	0	53	-	106
% Buses	-	-	0%	0%	0%	0%	-	2.3%	0%	0%	2.2%	-	0%	2.5%	0%	2.4%	-	2.3%
Bicycles on Road	0	-	1	0	0	1	-	13	0	0	13	-	0	16	0	16	-	30
% Bicycles on Road	-	-	2.9%	0%	0%	1.0%	-	0.6%	0%	0%	0.5%	-	0%	0.7%	0%	0.7%	-	0.6%
Pedestrians	-	102	-	-	-	-	164	-	-	-	-	3	-	-	-	-	2	
% Pedestrians	-	100%	-	-	-	-	99.4%	-	-	-	-	100%	-	-	-	-	100%	-
Bicycles on Crosswalk	-	0	-	-	-	-	1	-	-	-	-	0	-	-	-	-	0	
% Bicycles on Crosswalk	-	0%	-	-	-	-	0.6%	-	-	-	-	0%	-	-	-	-	0%	-

*Pedestrians and Bicycles on Crosswalk. L: Left, R: Right, T: Thru, U: U-Turn

Thu Oct 12, 2023 Full Length (7:30 AM-9:30 AM, 2 PM-6 PM) All Classes (Motorcycles, Lights, Single-Unit Trucks, Articulated Trucks, Buses, Pedestrians, Bicycles on Road, Bicycles on Crosswalk) All Movements ID: 1123807, Location: 48.452592, -123.360596, Site Code: TIN000693

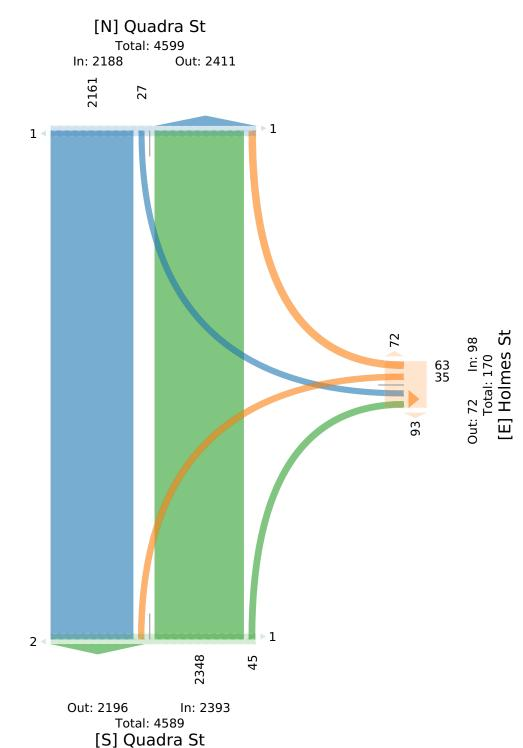
41

61





Provided by: McElhanney Kamloops 710 Laval Crescent, Kamloops, BC, V2C5P3, CA



[W] No Access, Sidewalk Only

Thu Oct 12, 2023 AM Peak (8:15 AM - 9:15 AM) All Classes (Motorcycles, Lights, Single-Unit Trucks, Articulated Trucks, Buses, Pedestrians, Bicycles on Road, Bicycles on Crosswalk) All Movements ID: 1123807, Location: 48.452592, -123.360596, Site Code: TIN000693



McElhanney

Provided by: McElhanney Kamloops 710 Laval Crescent, Kamloops, BC, V2C5P3, CA

Leg	No Access, Sid	ewalk Only	Holmes	St				Quadra	St				Quadra	St				
Direction	Eastbound		Westbo	und				Northbo	ound				Southb	ound				
Time	Арр	Ped*	L	R	U	Арр	Ped*	Т	R	U	Арр	Ped*	L	Т	U	Арр	Ped*	Int
2023-10-12 8:15AM	0	2	2	4	0	6	5	77	1	0	78	0	0	73	0	73	0	157
8:30AM	0	10	1	5	0	6	15	88	4	0	92	0	1	99	0	100	0	198
8:45AM	0	6	4	3	0	7	10	65	1	0	66	0	2	95	0	97	0	170
9:00AM	0	2	0	2	0	2	4	72	1	0	73	0	0	71	0	71	1	146
Total	0	20	7	14	0	21	34	302	7	0	309	0	3	338	0	341	1	671
% Approach	-	-	33.3%	66.7%	0%	-	-	97.7%	2.3%	0%	-	-	0.9%	99.1%	0%	-	-	-
% Total	0%	-	1.0%	2.1%	0%	3.1%	-	45.0%	1.0%	0%	46.1%	-	0.4%	50.4%	0%	50.8%	-	-
PHF	-	-	0.438	0.700	-	0.750	-	0.862	0.438	-	0.843	-	0.375	0.841	-	0.840	-	0.843
Motorcycles	0	-	0	0	0	0	-	0	0	0	0	-	0	2	0	2	-	2
% Motorcycles	-	-	0%	0%	0%	0%	-	0%	0%	0%	0%	-	0%	0.6%	0%	0.6%	-	0.3%
Lights	0	-	7	14	0	21	-	287	7	0	294	-	3	316	0	319	-	634
% Lights	-	-	100%	100%	0%	100%	-	95.0%	100%	0%	95.1%	-	100%	93.5%	0%	93.5%	-	94.5%
Single-Unit Trucks	0	-	0	0	0	0	-	4	0	0	4	-	0	5	0	5	-	9
% Single-Unit Trucks	-	-	0%	0%	0%	0%	-	1.3%	0%	0%	1.3%	-	0%	1.5%	0%	1.5%	-	1.3%
Articulated Trucks	0	-	0	0	0	0	-	0	0	0	0	-	0	0	0	0	-	0
% Articulated Trucks	-	-	0%	0%	0%	0%	-	0%	0%	0%	0%	-	0%	0%	0%	0%	-	0%
Buses	0	-	0	0	0	0	-	9	0	0	9	-	0	10	0	10	-	19
% Buses	-	-	0%	0%	0%	0%	-	3.0%	0%	0%	2.9%	-	0%	3.0%	0%	2.9%	-	2.8%
Bicycles on Road	0	-	0	0	0	0	-	2	0	0	2	-	0	5	0	5	-	7
% Bicycles on Road	-	-	0%	0%	0%	0%	-	0.7%	0%	0%	0.6%	-	0%	1.5%	0%	1.5%	-	1.0%
Pedestrians	-	20	-	-	-	-	34	-	-	-	-	0	-	-	-	-	1	
% Pedestrians	-	100%	-	-	-	-	100%	-	-	-	-	-	-	-	-	-	100%	-
Bicycles on Crosswalk	-	0	-	-	-	-	0	-	-	-	-	0	-	-	-	-	0	
% Bicycles on Crosswalk	-	0%	-	-	-	-	0%	-	-	-	-	-	-	-	-	-	0%	-

*Pedestrians and Bicycles on Crosswalk. L: Left, R: Right, T: Thru, U: U-Turn

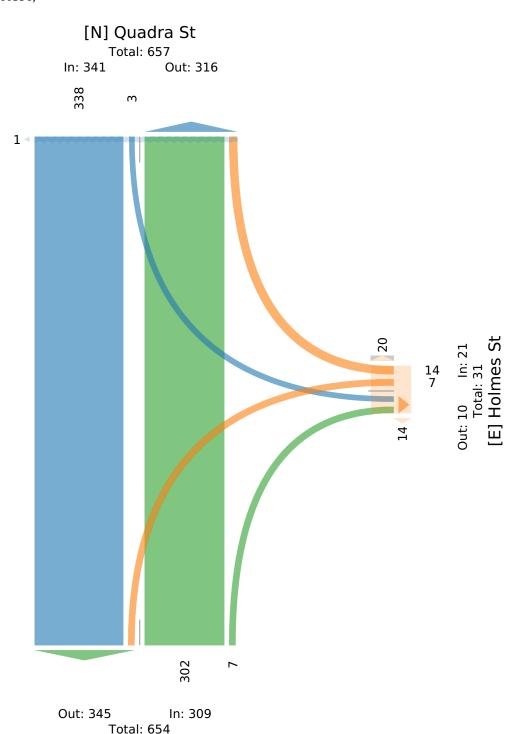
Thu Oct 12, 2023 AM Peak (8:15 AM - 9:15 AM) All Classes (Motorcycles, Lights, Single-Unit Trucks, Articulated Trucks, Buses, Pedestrians, Bicycles on Road, Bicycles on Crosswalk) All Movements ID: 1123807, Location: 48.452592, -123.360596, Site Code: TIN000693

13

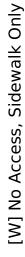




Provided by: McElhanney Kamloops 710 Laval Crescent, Kamloops, BC, V2C5P3, CA



Total: 654 [S] Quadra St



Thu Oct 12, 2023 PM Peak (4:15 PM - 5:15 PM) - Overall Peak Hour All Classes (Motorcycles, Lights, Single-Unit Trucks, Articulated Trucks, Buses, Pedestrians, Bicycles on Road, Bicycles on Crosswalk) All Movements ID: 1123807, Location: 48.452592, -123.360596, Site Code: TIN000693



McElhanney

Provided by: McElhanney Kamloops 710 Laval Crescent, Kamloops, BC, V2C5P3, CA

Leg	No Access, Sid	lewalk Only	Holmes	Quadra	St				Quadra									
Direction	Eastbound		Westbo	und				Northbo	ound				Southbo	ound				
Time	Арр	Ped*	L	R	U	Арр	Ped*	Т	R	U	Арр	Ped*	L	Т	U	Арр	Ped*	Int
2023-10-12 4:15PM	0	1	0	3	0	3	4	141	2	0	143	0	2	101	0	103	0	249
4:30PM	0	3	1	0	0	1	5	136	3	0	139	0	1	108	0	109	1	249
4:45PM	0	2	3	3	0	6	7	114	3	0	117	0	6	82	0	88	0	211
5:00PM	0	3	4	3	0	7	9	140	0	0	140	0	1	102	0	103	0	250
Total	0	9	8	9	0	17	25	531	8	0	539	0	10	393	0	403	1	959
% Approach	-	-	47.1%	52.9%	0%	-	-	98.5%	1.5%	0%	-	-	2.5%	97.5%	0%	-	-	-
% Total	0%	-	0.8%	0.9%	0%	1.8%	-	55.4%	0.8%	0%	56.2%	-	1.0%	41.0%	0%	42.0%	-	-
PHF	-	-	0.583	0.750	-	0.667	-	0.945	0.667	-	0.945	-	0.417	0.915	-	0.930	-	0.959
Motorcycles	0	-	0	0	0	0	-	5	0	0	5	-	0	1	0	1	-	6
% Motorcycles	-	-	0%	0%	0%	0%	-	0.9%	0%	0%	0.9%	-	0%	0.3%	0%	0.2%	-	0.6%
Lights	0	-	7	9	0	16	-	510	8	0	518	-	10	380	0	390	-	924
% Lights	-	-	87.5%	100%	0%	94.1%	-	96.0%	100%	0%	96.1%	-	100%	96.7%	0%	96.8%	-	96.4%
Single-Unit Trucks	0	-	0	0	0	0	-	6	0	0	6	-	0	0	0	0	-	6
% Single-Unit Trucks	-	-	0%	0%	0%	0%	-	1.1%	0%	0%	1.1%	-	0%	0%	0%	0%	-	0.6%
Articulated Trucks	0	-	0	0	0	0	-	0	0	0	0	-	0	0	0	0	-	0
% Articulated Trucks	-	-	0%	0%	0%	0%	-	0%	0%	0%	0%	-	0%	0%	0%	0%	-	0%
Buses	0	-	0	0	0	0	-	8	0	0	8	-	0	7	0	7	-	15
% Buses	-	-	0%	0%	0%	0%	-	1.5%	0%	0%	1.5%	-	0%	1.8%	0%	1.7%	-	1.6%
Bicycles on Road	0	-	1	0	0	1	-	2	0	0	2	-	0	5	0	5	-	8
% Bicycles on Road	-	-	12.5%	0%	0%	5.9%	-	0.4%	0%	0%	0.4%	-	0%	1.3%	0%	1.2%	-	0.8%
Pedestrians	-	9	-	-	-	-	25	-	-	-	-	0	-	-	-	-	1	
% Pedestrians	-	100%	-	-	-	-	100%	-	-	-	-	-	-	-	-	-	100%	-
Bicycles on Crosswalk	-	0	-	-	-	-	0	-	-	-	-	0	-	-	-	-	0	
% Bicycles on Crosswalk	-	0%	-	-	-	-	0%	-	-	-	-	-	-	-	-	-	0%	-

*Pedestrians and Bicycles on Crosswalk. L: Left, R: Right, T: Thru, U: U-Turn

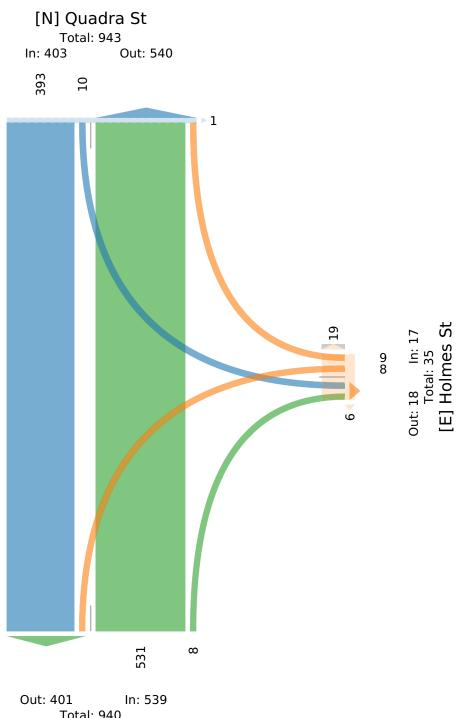
Thu Oct 12, 2023 PM Peak (4:15 PM - 5:15 PM) - Overall Peak Hour All Classes (Motorcycles, Lights, Single-Unit Trucks, Articulated Trucks, Buses, Pedestrians, Bicycles on Road, Bicycles on Crosswalk) All Movements ID: 1123807, Location: 48.452592, -123.360596, Site Code: TIN000693

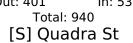
ഹ





Provided by: McElhanney Kamloops 710 Laval Crescent, Kamloops, BC, V2C5P3, CA





[W] No Access, Sidewalk Only